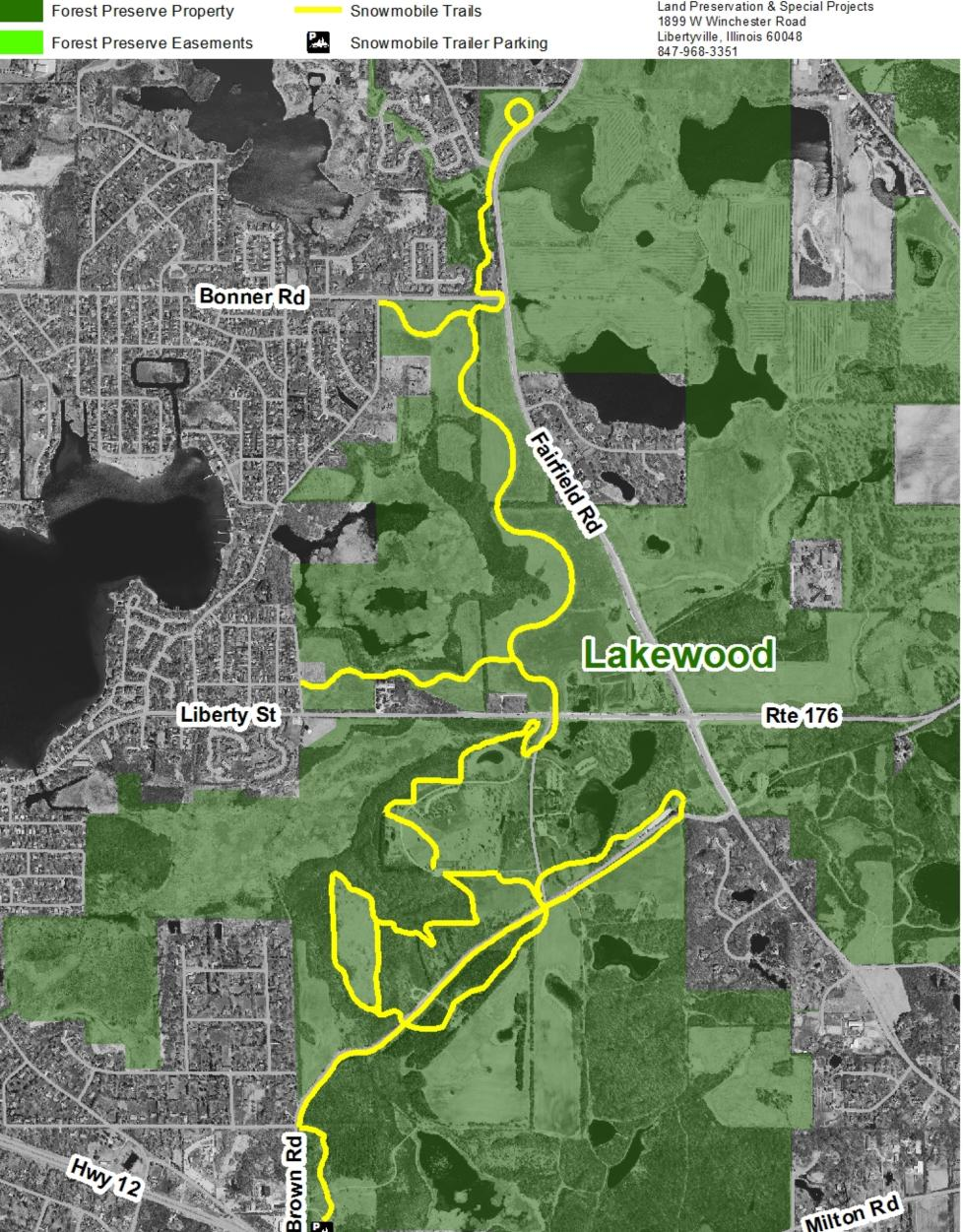
## Legend

Prepared using information from: Lake County Dept. of Information & Technology: GIS/Mapping Division 18 North County Street Waukegan, Illinois 60085-4357 847-377-2373

Map Prepared 16 October 2015

Courtesy Copy Only. Property boundaries indicated are provided for general location purposes. Wetland and flood limits shown are approximate and should not be used to determine setbacks for structure or as a basis for purchasing property.

2014 Aerial Photo





## Legend

Forest Preserve Property

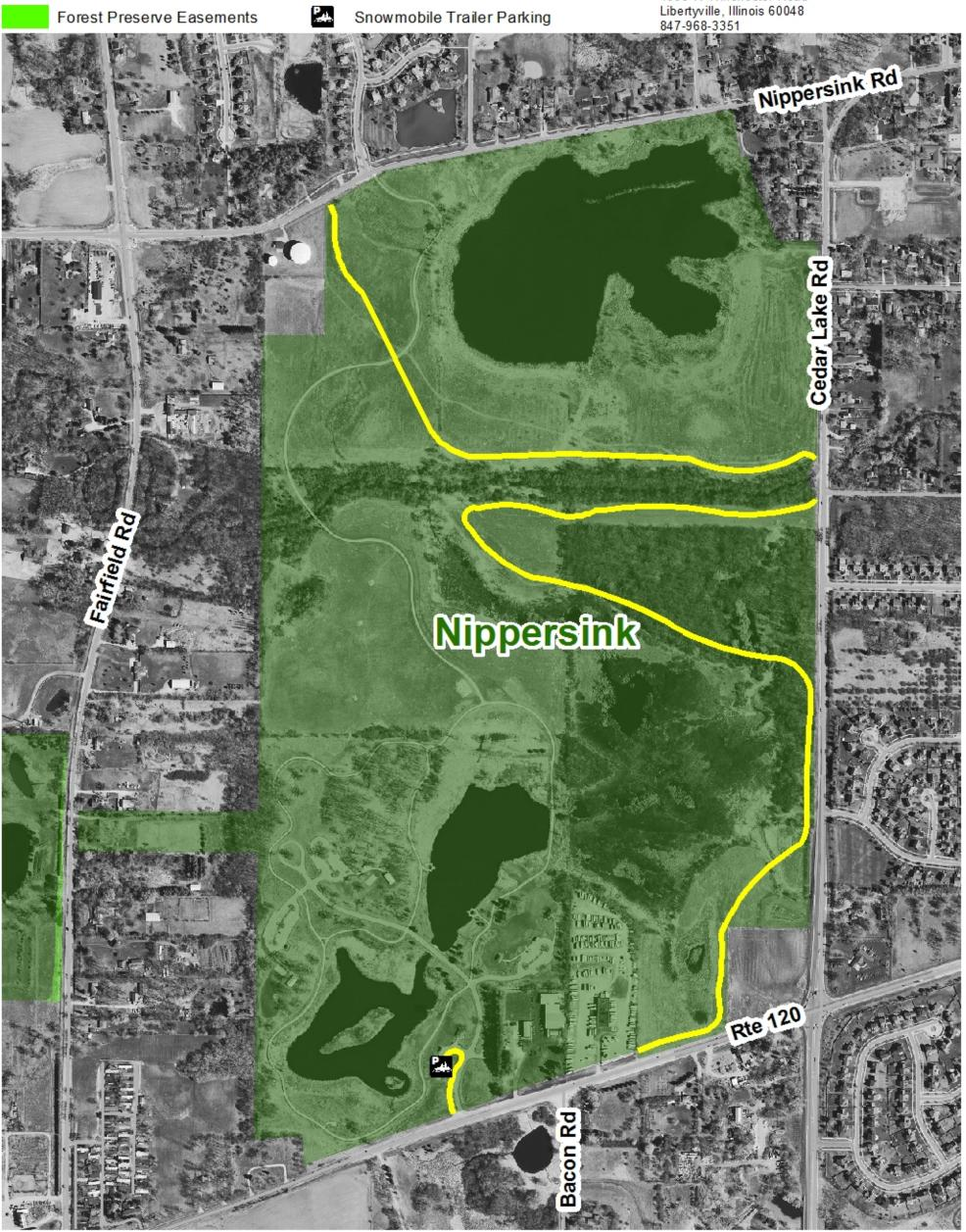
Prepared using information from: Lake County Dept. of Information & Technology: GIS/Mapping Division 18 North County Street Waukegan, Illinois 60085-4357 847-377-2373

Map Prepared 16 October 2015

Snowmobile Trails

Courtesy Copy Only.
Property boundaries indicated are provided for general location purposes. Wetland and flood limits shown are approximate and should not be used to determine setbacks for structure or as a basis for purchasing property.

2014 Aerial Photo





#### Legend

Forest Preserve Property

Forest Preserve Easements

Prepared using information from: Lake County Dept. of Information & Technology: GIS/Mapping Division 18 North County Street Waukegan, Illinois 60085-4357 847-377-2373

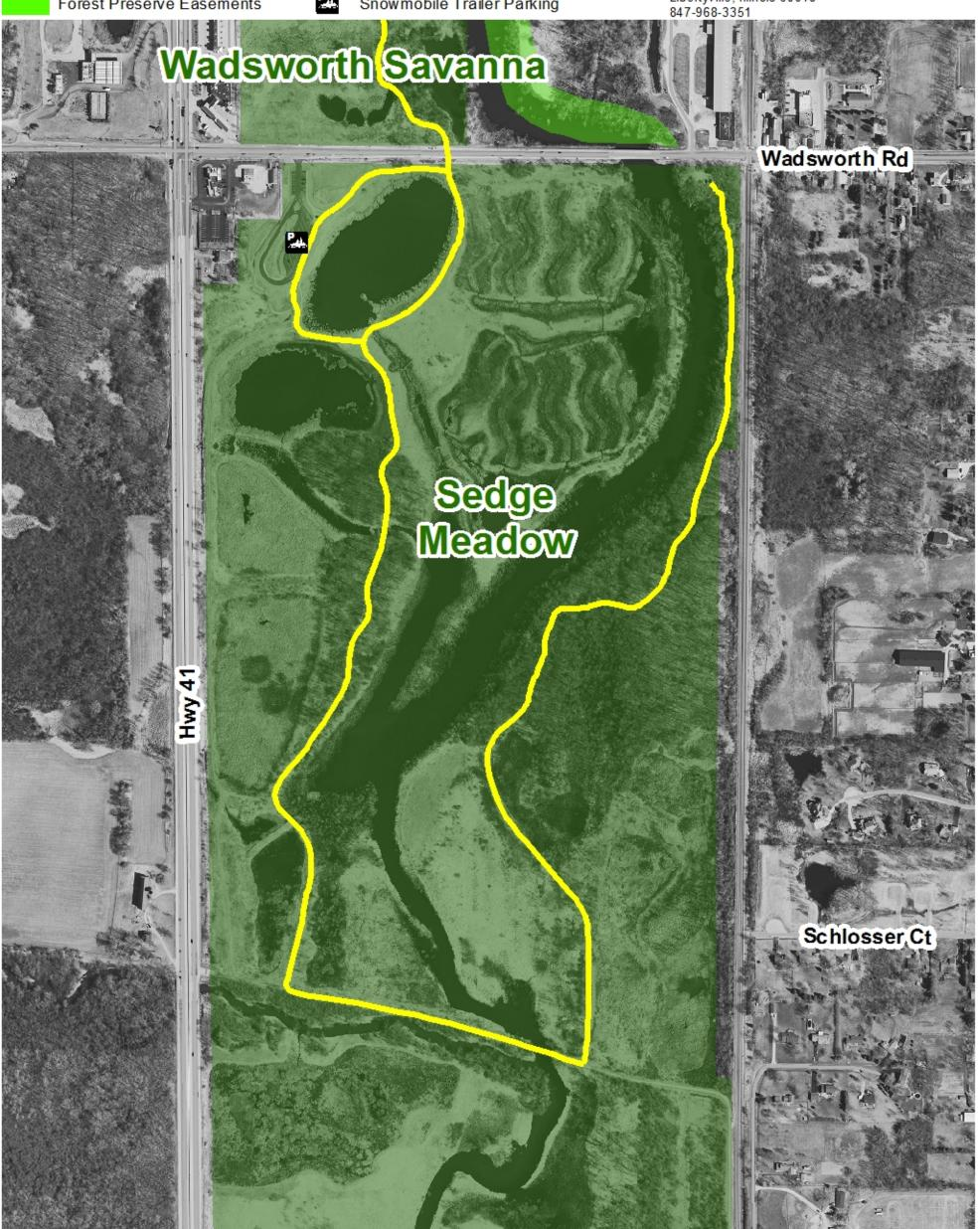
Map Prepared 16 October 2015

Snowmobile Trails

Snowmobile Trailer Parking

Courtesy Copy Only. Property boundaries indicated are provided for general location purposes. Wetland and flood limits shown are approximate and should not be used to determine setbacks for structure or as a basis for purchasing property.

2014 Aerial Photo





## Legend

Forest Preserve Property

Prepared using information from: Lake County Dept. of Information & Technology: GIS/Mapping Division 18 North County Street Waukegan, Illinois 60085-4357 847-377-2373

Map Prepared 16 October 2015

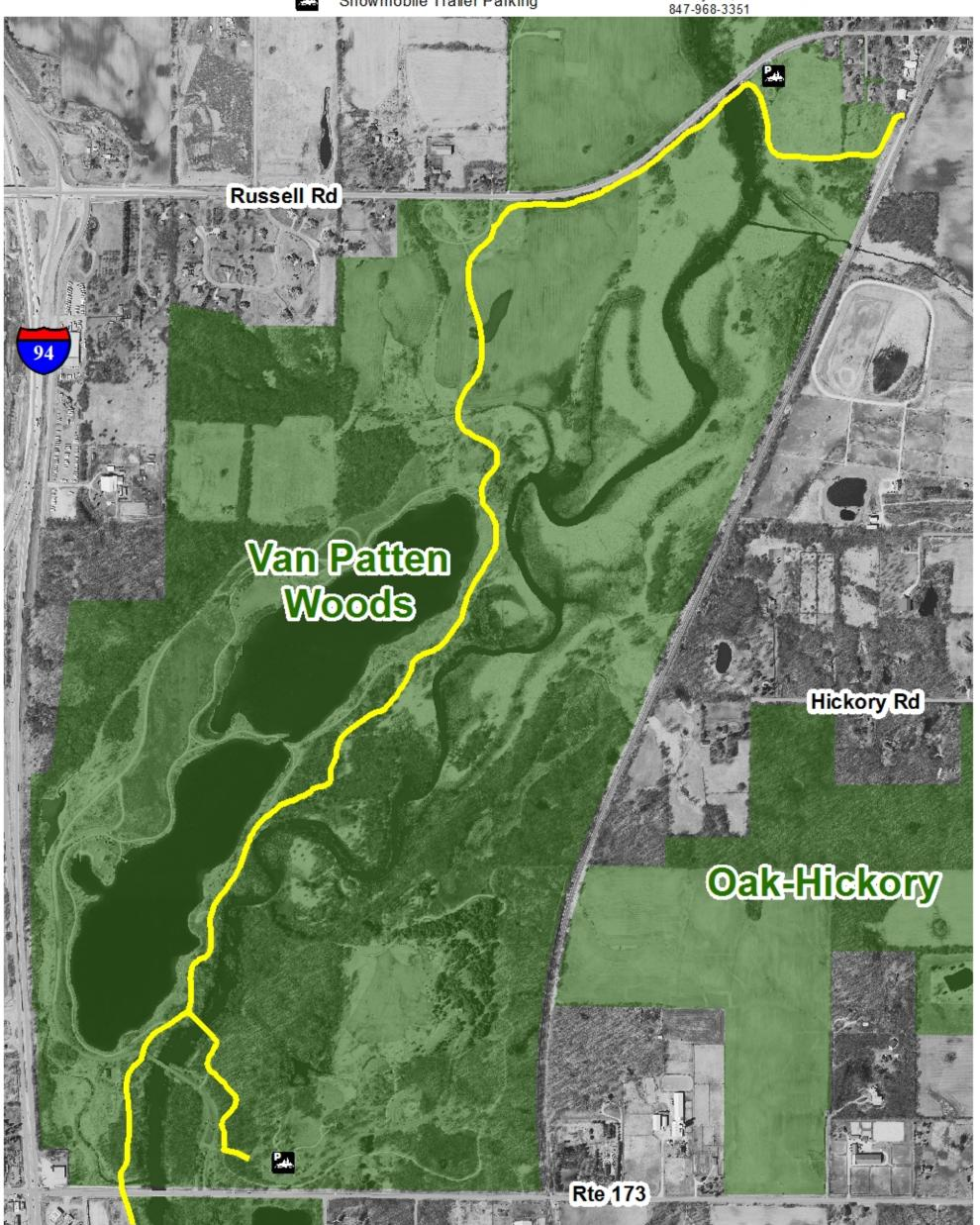
Snowmobile Trails

Snowmobile Trailer Parking

Courtesy Copy Only. Property boundaries indicated are provided for general location purposes. Wetland and flood limits shown are approximate and should not be used to determine setbacks for structure or as a basis for purchasing property.

2014 Aerial Photo

Lake County Forest Preserve District Land Preservation & Special Projects 1899 W Winchester Road Libertyville, Illinois 60048





1,100

## Legend

Forest Preserve Property

Prepared using information from: Lake County Dept. of Information & Technology: GIS/Mapping Division 18 North County Street Waukegan, Illinois 60085-4357 847-377-2373

Map Prepared 16 October 2015

Snowmobile Trails

Courtesy Copy Only. Property boundaries indicated are provided for general location purposes. Wetland and flood limits shown are approximate and should not be used to determine setbacks for structure or as a basis for purchasing property.

2014 Aerial Photo

