

Snowmobile Trails

Prepared using information from:
Lake County Dept. of Information
& Technology: GIS/Mapping Division
18 North County Street
Waukegan, Illinois 60085-4357
847-377-2373

Map Prepared 16 October 2015



Courtesy Copy Only.
Property boundaries indicated are provided
for general location purposes. Wetland
and flood limits shown are approximate and
should not be used to determine setbacks for
structure or as a basis for purchasing property.

2014 Aerial Photo

Legend

-  Forest Preserve Property
-  Snowmobile Trails

Lake County Forest Preserve District
Land Preservation & Special Projects
1899 W Winchester Road
Libertyville, Illinois 60048
847-968-3351



Snowmobile Trails

Prepared using information from:
Lake County Dept. of Information
& Technology: GIS/Mapping Division
18 North County Street
Waukegan, Illinois 60085-4357
847-377-2373

Courtesy Copy Only.
Property boundaries indicated are provided
for general location purposes. Wetland
and flood limits shown are approximate and
should not be used to determine setbacks for
structure or as a basis for purchasing property.


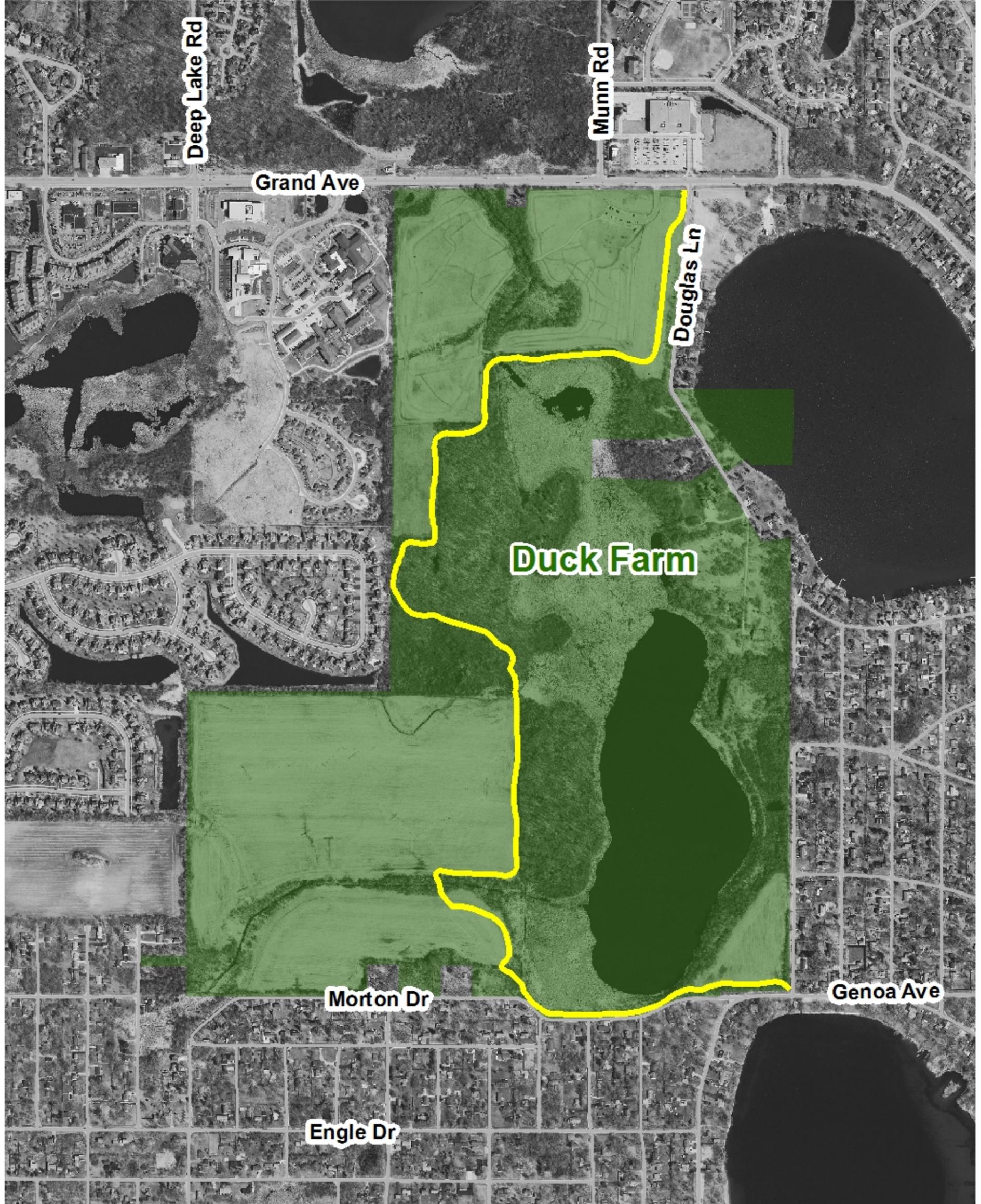
Map Prepared 19 October 2015

2014 Aerial Photo

Legend

-  Forest Preserve Property
-  Snowmobile Trails

Lake County Forest Preserve District
Land Preservation & Special Projects
1899 W Winchester Road
Libertyville, Illinois 60048
847-968-3351



Snowmobile Trails

Prepared using information from:
Lake County Dept. of Information
& Technology: GIS/Mapping Division
18 North County Street
Waukegan, Illinois 60085-4357
847-377-2373

Courtesy Copy Only.
Property boundaries indicated are provided
for general location purposes. Wetland
and flood limits shown are approximate and
should not be used to determine setbacks for
structure or as a basis for purchasing property.


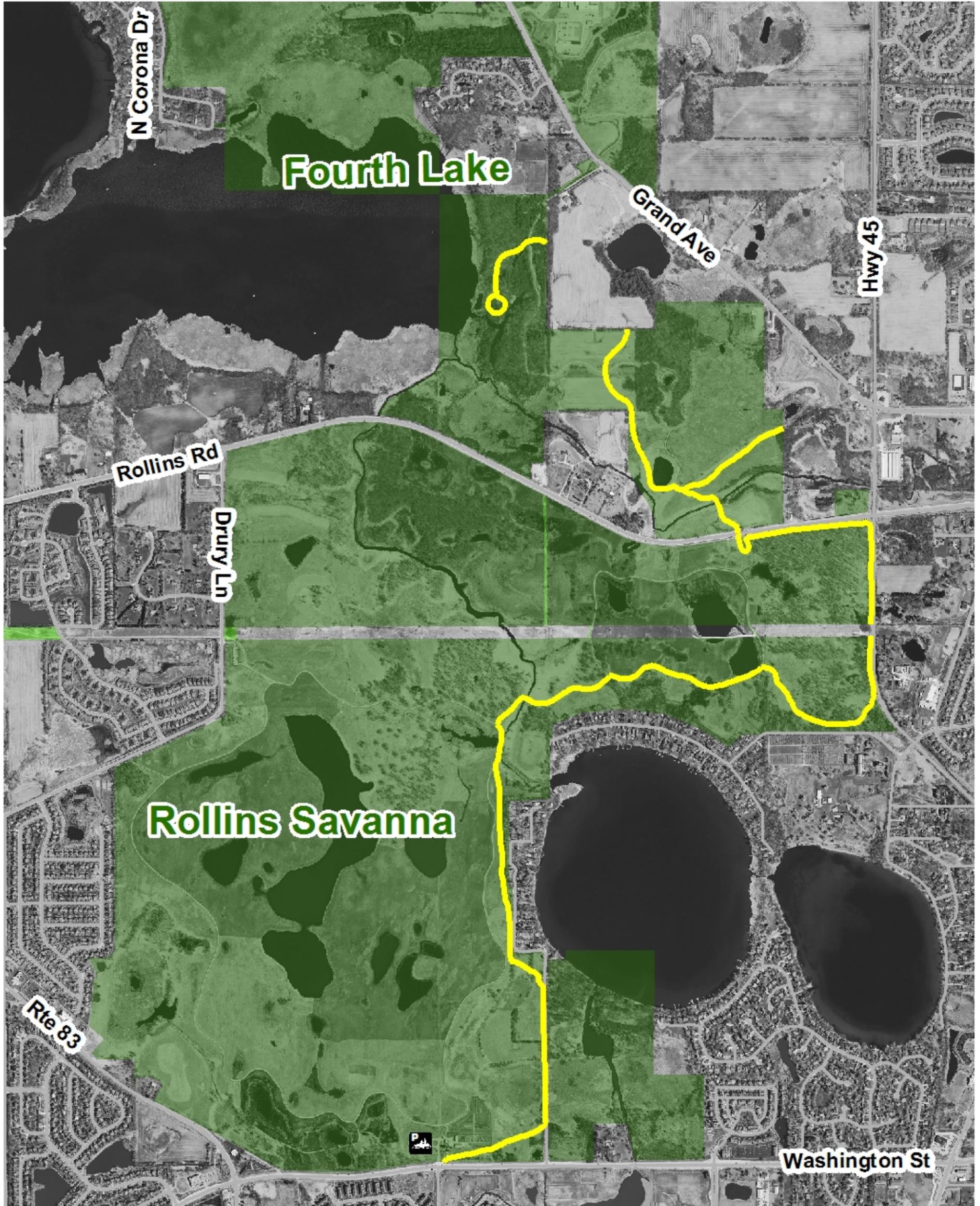
Legend

-  Forest Preserve Property
-  Forest Preserve Easements
-  Snowmobile Trails
-  Snowmobile Trailer Parking

Map Prepared 16 October 2015

2014 Aerial Photo

Lake County Forest Preserve District
Land Preservation & Special Projects
1899 W Winchester Road
Libertyville, Illinois 60048
847-968-3351



Snowmobile Trails

Prepared using information from:
Lake County Dept. of Information
& Technology: GIS/Mapping Division
18 North County Street
Waukegan, Illinois 60085-4357
847-377-2373

Courtesy Copy Only.
Property boundaries indicated are provided
for general location purposes. Wetland
and flood limits shown are approximate and
should not be used to determine setbacks for
structure or as a basis for purchasing property.


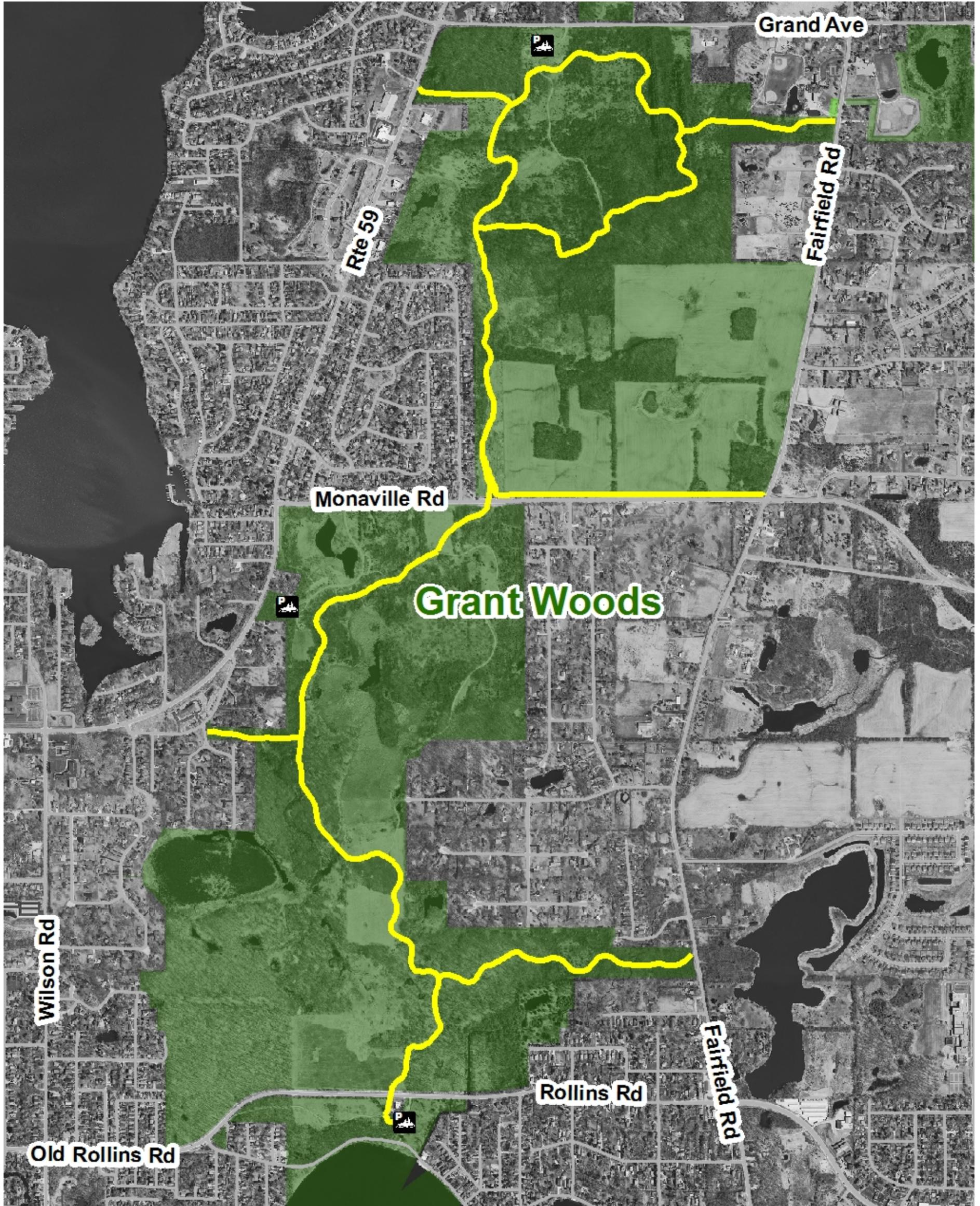
Legend

-  Forest Preserve Property
-  Forest Preserve Easements
-  Snowmobile Trails
-  Snowmobile Trailer Parking

Map Prepared 16 October 2015

2014 Aerial Photo

Lake County Forest Preserve District
Land Preservation & Special Projects
1899 W Winchester Road
Libertyville, Illinois 60048
847-968-3351



Snowmobile Trails

Prepared using information from:
Lake County Dept. of Information
& Technology: GIS/Mapping Division
18 North County Street
Waukegan, Illinois 60085-4357
847-377-2373

Courtesy Copy Only.
Property boundaries indicated are provided
for general location purposes. Wetland
and flood limits shown are approximate and
should not be used to determine setbacks for
structure or as a basis for purchasing property.


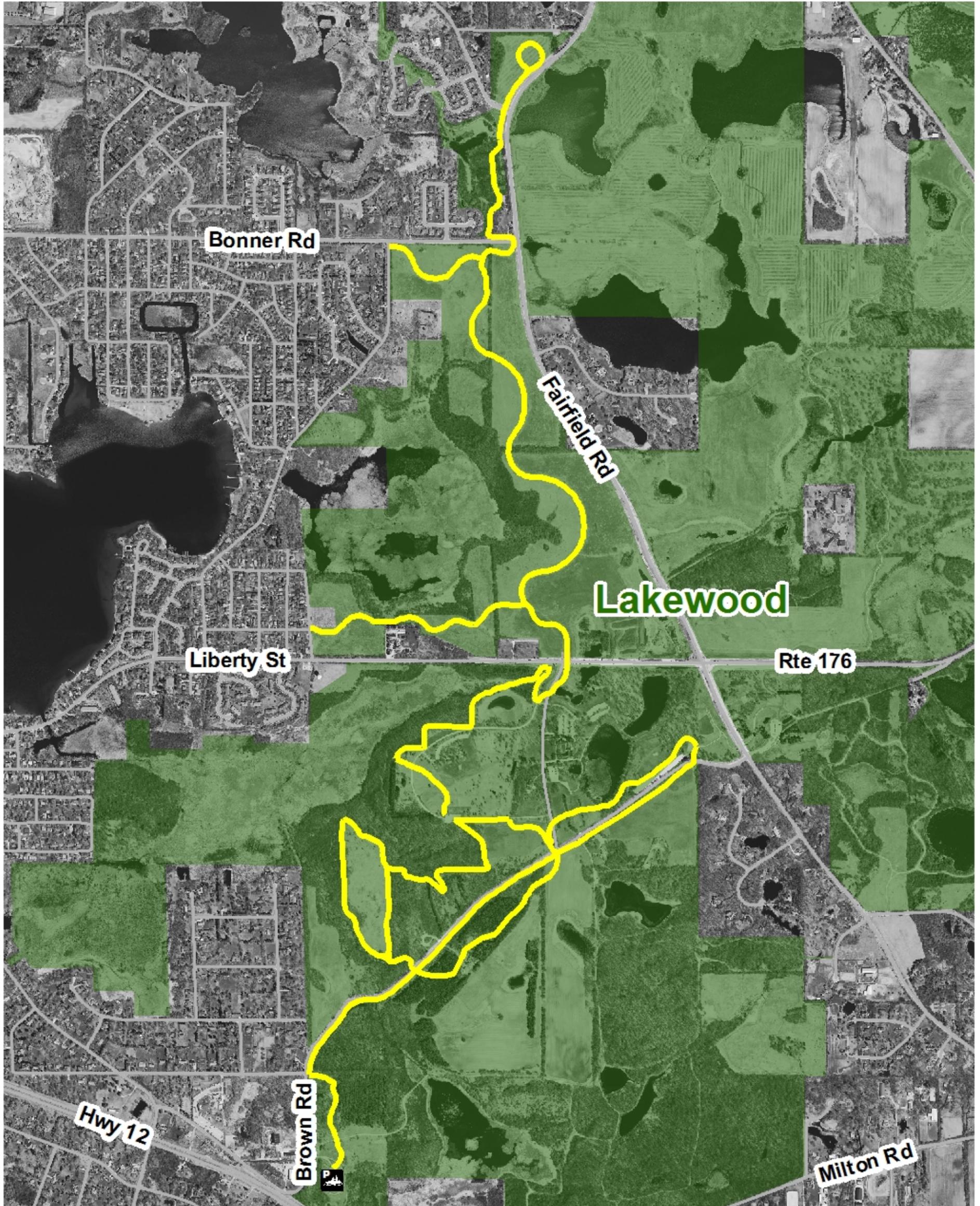
Legend

- Forest Preserve Property
- Forest Preserve Easements
- Snowmobile Trails
- Snowmobile Trailer Parking

Map Prepared 16 October 2015

2014 Aerial Photo

Lake County Forest Preserve District
Land Preservation & Special Projects
1899 W Winchester Road
Libertyville, Illinois 60048
847-968-3351



Snowmobile Trails

Prepared using information from:
Lake County Dept. of Information
& Technology: GIS/Mapping Division
18 North County Street
Waukegan, Illinois 60085-4357
847-377-2373

Courtesy Copy Only.
Property boundaries indicated are provided
for general location purposes. Wetland
and flood limits shown are approximate and
should not be used to determine setbacks for
structure or as a basis for purchasing property.


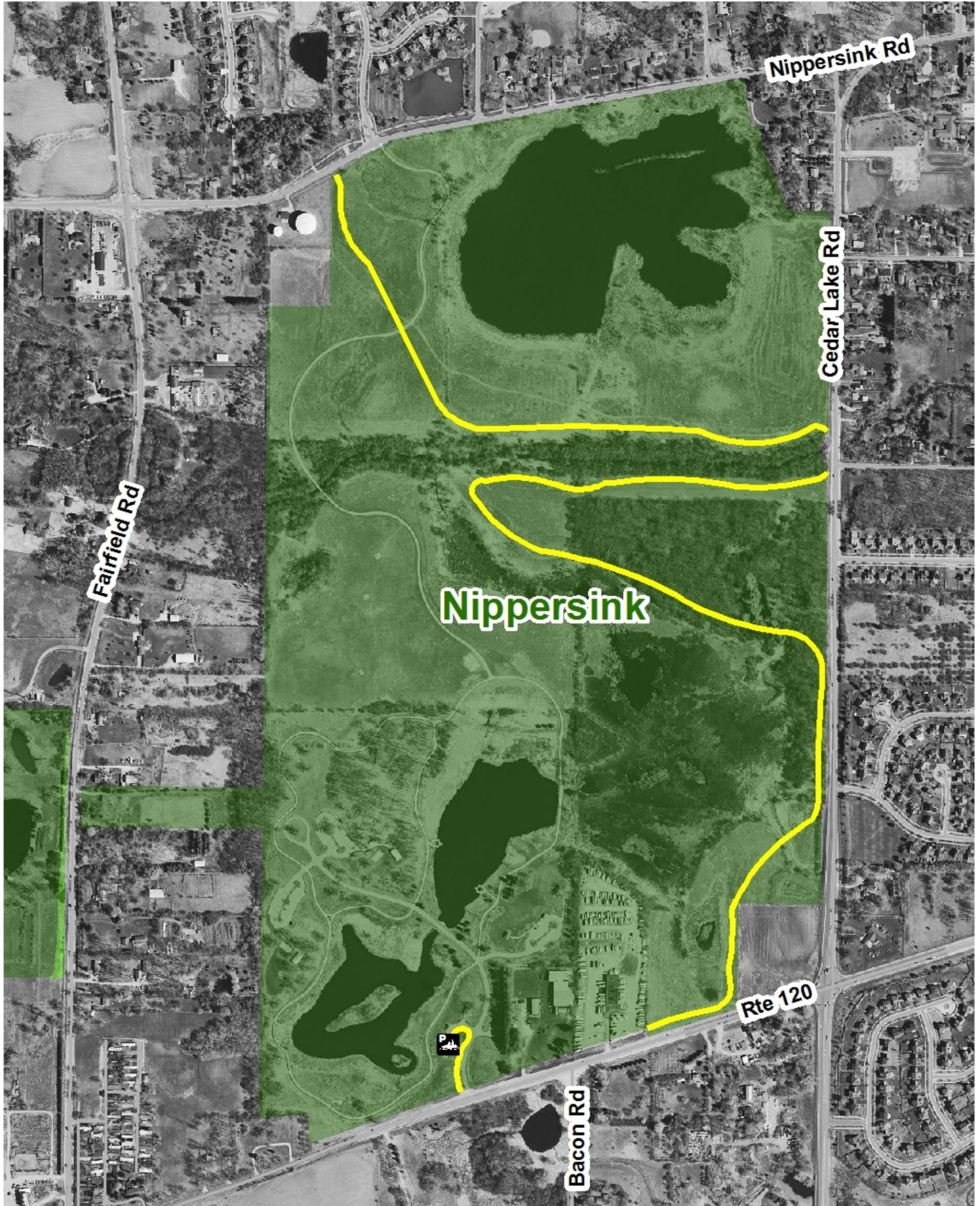
Legend

-  Forest Preserve Property
-  Forest Preserve Easements
-  Snowmobile Trails
-  Snowmobile Trailer Parking

Map Prepared 16 October 2015

2014 Aerial Photo

Lake County Forest Preserve District
Land Preservation & Special Projects
1899 W Winchester Road
Libertyville, Illinois 60048
847-968-3351



Snowmobile Trails

Prepared using information from:
Lake County Dept. of Information
& Technology: GIS/Mapping Division
18 North County Street
Waukegan, Illinois 60085-4357
847-377-2373

Courtesy Copy Only.
Property boundaries indicated are provided
for general location purposes. Wetland
and flood limits shown are approximate and
should not be used to determine setbacks for
structure or as a basis for purchasing property.

Legend

 Forest Preserve Property

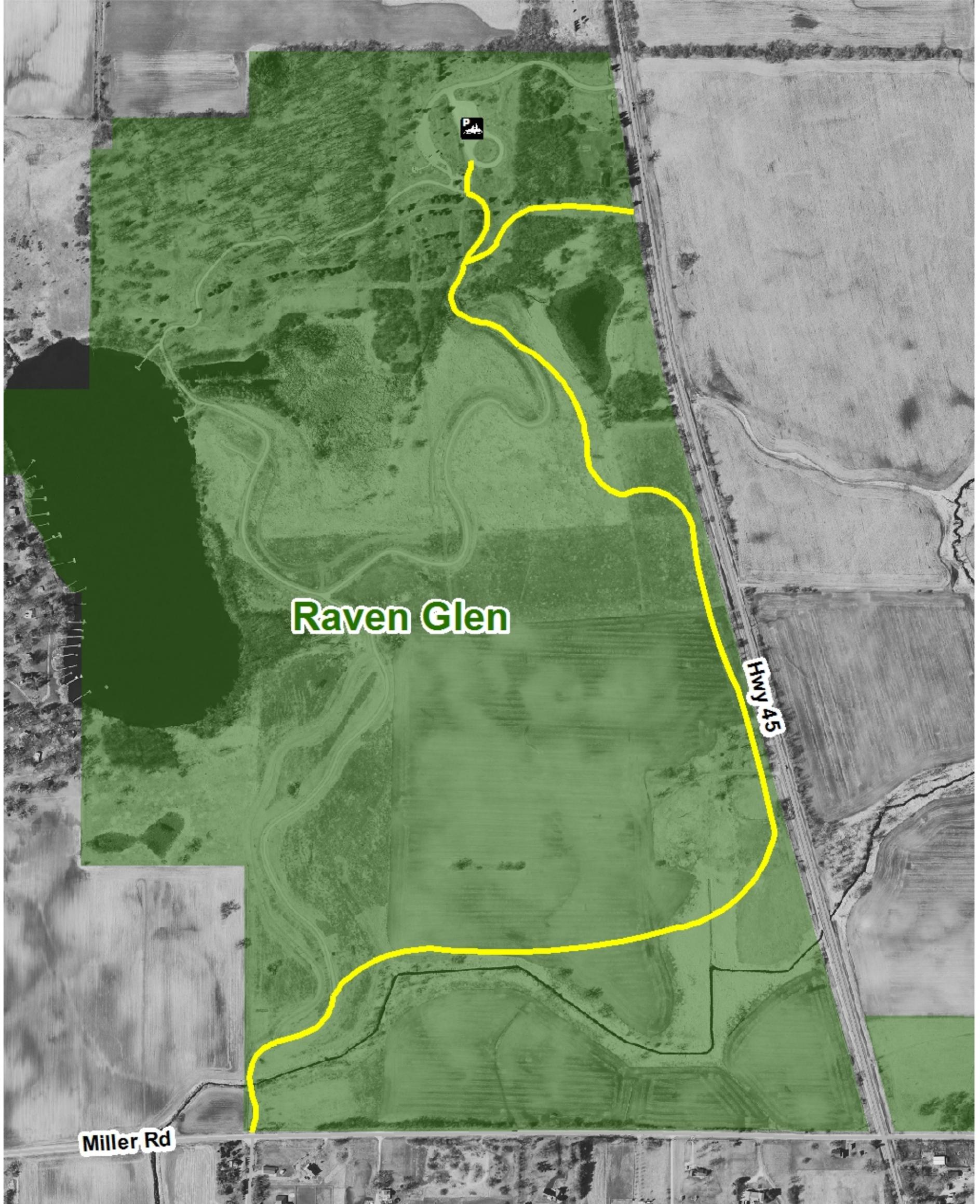
 Snowmobile Trails

 Snowmobile Trailer Parking

Map Prepared 16 October 2015

2014 Aerial Photo

Lake County Forest Preserve District
Land Preservation & Special Projects
1899 W Winchester Road
Libertyville, Illinois 60048
847-968-3351



0 350 700 1,400 Feet



Snowmobile Trails

Prepared using information from:
Lake County Dept. of Information
& Technology: GIS/Mapping Division
18 North County Street
Waukegan, Illinois 60085-4357
847-377-2373

Courtesy Copy Only.
Property boundaries indicated are provided
for general location purposes. Wetland
and flood limits shown are approximate and
should not be used to determine setbacks for
structure or as a basis for purchasing property.


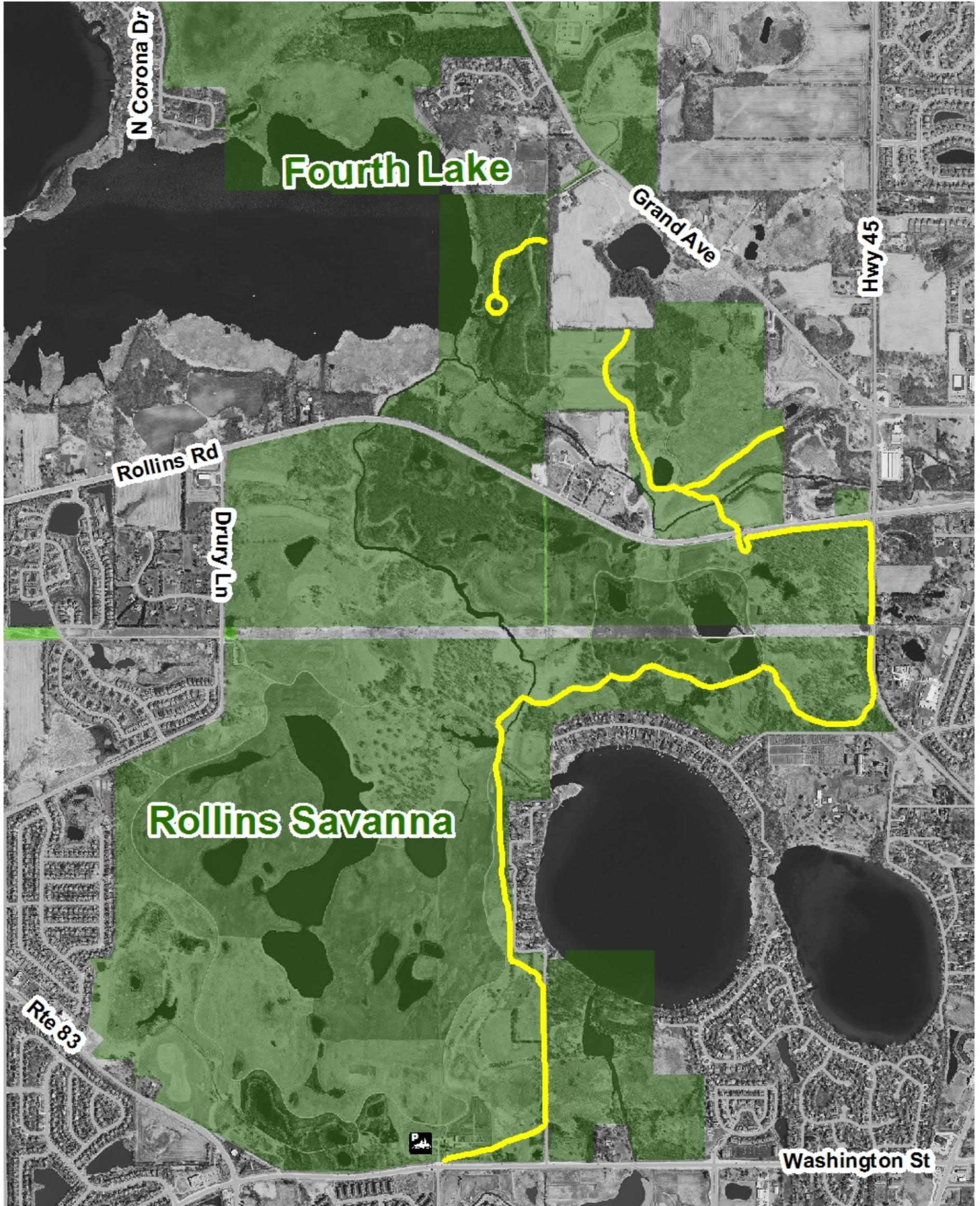
Legend

-  Forest Preserve Property
-  Forest Preserve Easements
-  Snowmobile Trails
-  Snowmobile Trailer Parking

Map Prepared 16 October 2015

2014 Aerial Photo

Lake County Forest Preserve District
Land Preservation & Special Projects
1899 W Winchester Road
Libertyville, Illinois 60048
847-968-3351



Snowmobile Trails

Prepared using information from:
Lake County Dept. of Information
& Technology: GIS/Mapping Division
18 North County Street
Waukegan, Illinois 60085-4357
847-377-2373

Courtesy Copy Only.
Property boundaries indicated are provided
for general location purposes. Wetland
and flood limits shown are approximate and
should not be used to determine setbacks for
structure or as a basis for purchasing property.


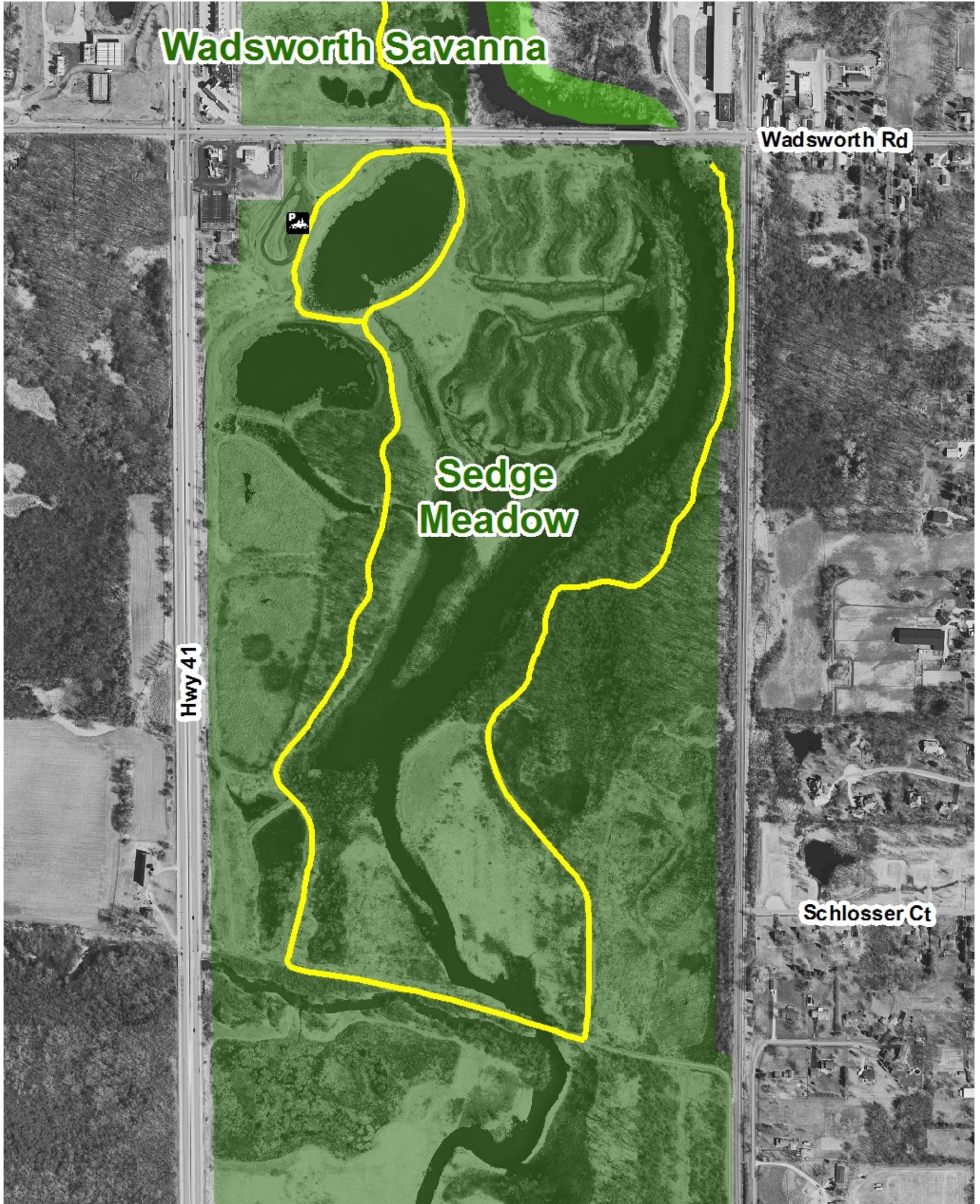
Legend

-  Forest Preserve Property
-  Forest Preserve Easements
-  Snowmobile Trails
-  Snowmobile Trailer Parking

Map Prepared 16 October 2015

2014 Aerial Photo

Lake County Forest Preserve District
Land Preservation & Special Projects
1899 W Winchester Road
Libertyville, Illinois 60048
847-968-3351



Snowmobile Trails

Prepared using information from:
Lake County Dept. of Information
& Technology: GIS/Mapping Division
18 North County Street
Waukegan, Illinois 60085-4357
847-377-2373

Courtesy Copy Only.
Property boundaries indicated are provided
for general location purposes. Wetland
and flood limits shown are approximate and
should not be used to determine setbacks for
structure or as a basis for purchasing property.

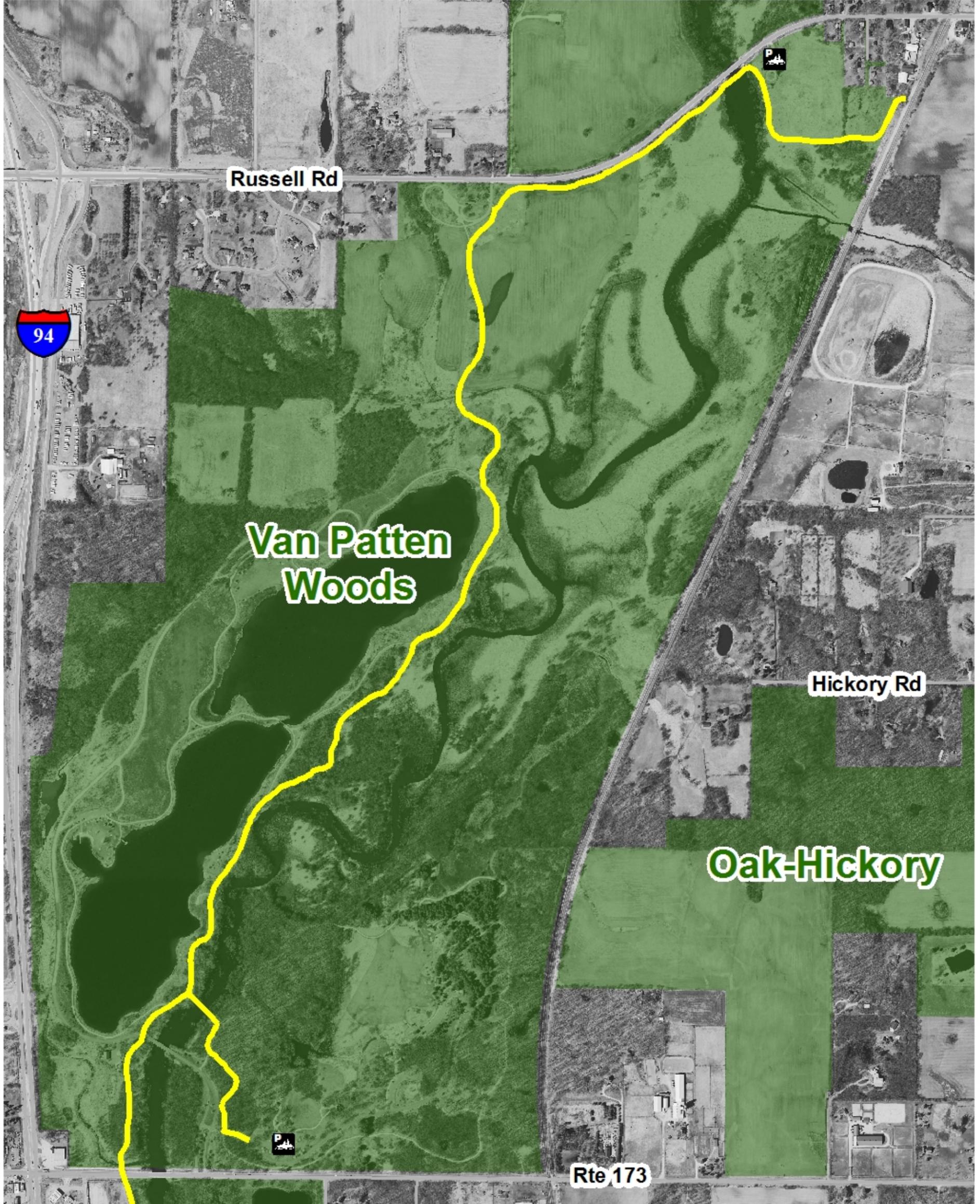
Legend

-  Forest Preserve Property
-  Snowmobile Trails
-  Snowmobile Trailer Parking

Map Prepared 16 October 2015

2014 Aerial Photo

Lake County Forest Preserve District
Land Preservation & Special Projects
1899 W Winchester Road
Libertyville, Illinois 60048
847-968-3351



0 550 1,100 2,200 Feet



Snowmobile Trails

Prepared using information from:
Lake County Dept. of Information
& Technology: GIS/Mapping Division
18 North County Street
Waukegan, Illinois 60085-4357
847-377-2373

Courtesy Copy Only.
Property boundaries indicated are provided
for general location purposes. Wetland
and flood limits shown are approximate and
should not be used to determine setbacks for
structure or as a basis for purchasing property.

Legend

-  Forest Preserve Property
-  Forest Preserve Easements

 Snowmobile Trails

Map Prepared 16 October 2015

2014 Aerial Photo

Lake County Forest Preserve District
Land Preservation & Special Projects
1899 W Winchester Road
Libertyville, Illinois 60048
847-968-3351



0 800 1,600 3,200 Feet



Snowmobile Trails

Prepared using information from:
Lake County Dept. of Information
& Technology: GIS/Mapping Division
18 North County Street
Waukegan, Illinois 60085-4357
847-377-2373

Courtesy Copy Only.
Property boundaries indicated are provided
for general location purposes. Wetland
and flood limits shown are approximate and
should not be used to determine setbacks for
structure or as a basis for purchasing property.

Legend

-  Forest Preserve Property
-  Snowmobile Trails
-  Snowmobile Trailer Parking

Map Prepared 19 October 2015

2014 Aerial Photo

Lake County Forest Preserve District
Land Preservation & Special Projects
1899 W Winchester Road
Libertyville, Illinois 60048
847-968-3351

